# Suburb Profile Report Cringila NSW 2502

Prepared on 04 September 2024

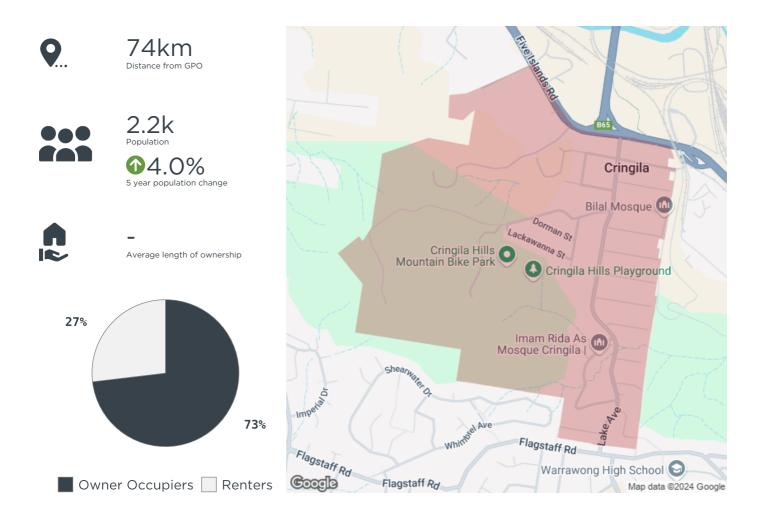
Prepared by Dimosons Sales | | 02 4258 0088

# CoreLogic



### Suburb Profile Report Cringila NSW 2502

### CoreLogic



The size of Cringila is approximately 1.8 square kilometres. It has 5 parks covering nearly 6.2% of total area. The population of Cringila in 2011 was 2,114 people. By 2016 the population was 2,199 showing a population growth of 4.0% in the area during that time. The predominant age group in Cringila is 0-9 years. Households in Cringila are primarily couples with children and are likely to be repaying \$1400 - \$1799 per month on mortgage repayments. In general, people in Cringila work in a labourer occupation. In 2011, 74.5% of the homes in Cringila were owner-occupied compared with 68.5% in 2016. Currently the median sales price of houses in the area is \$695,000.

Total dwellings	Total new listings*	Median Value	Total number currently listed
728	14	\$744,833	2
45	1	\$640,422	0

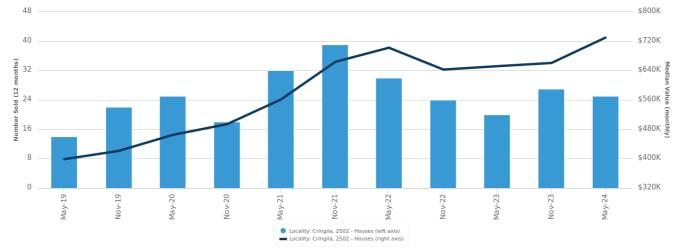
\*Total number of unique properties listed for sale over the past 12 months.

#### 04 September 2024

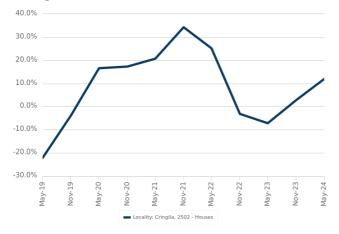
© Copyright 2024 | RP Data Pty Ltd trading as CoreLogic Asia Pacific (CoreLogic) and its licensors are the sole and exclusive owners of all rights, title and interest (including intellectual property rights) subsisting in this publication including any data, analytics, statistics and other information. All rights reserved. No reproduction, distribution, or transmission of the copyrighted materials is permitted. The information is deemed reliable but not guaranteed.

Houses: For Sale

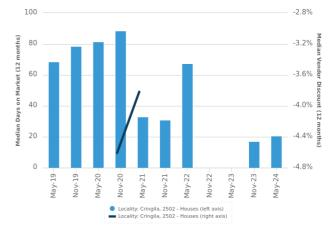


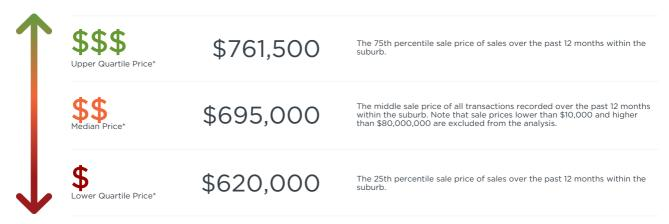


Change in Median Value



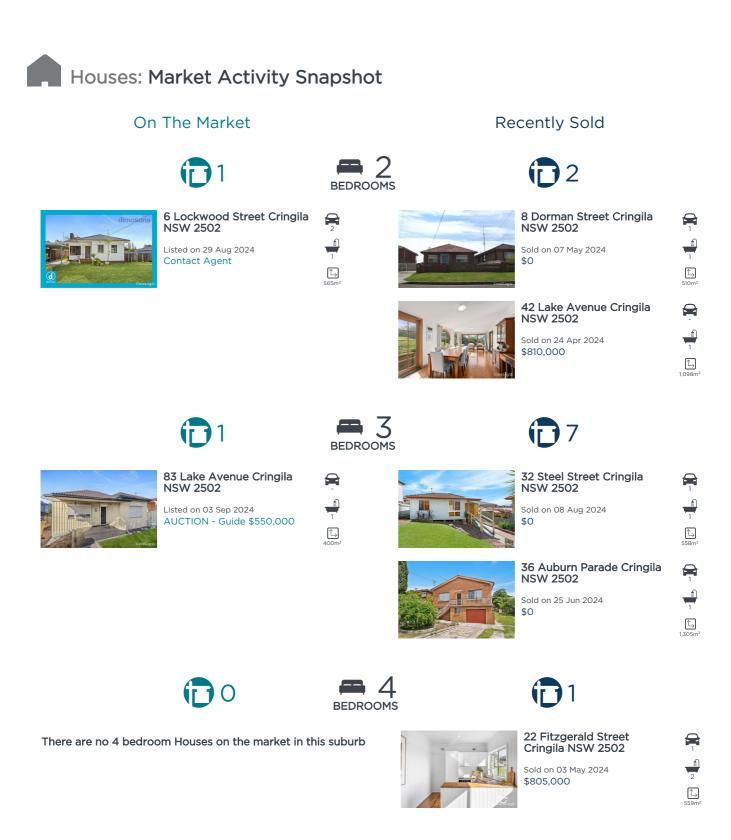
Median Days on Market vs. Median Vendor Discount





\*Statistics are calculated over a rolling 12 month period

04 September 2024



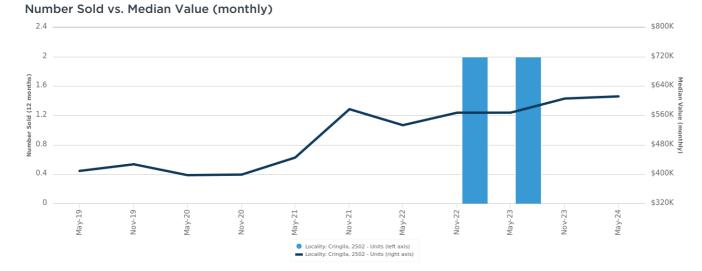
= number of houses currently On the Market or Sold within the last 6 months

04 September 2024

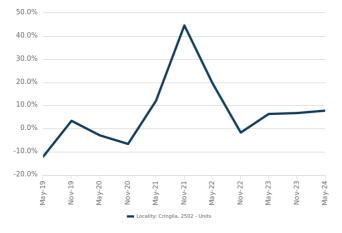
© Copyright 2024 | RP Data Pty Ltd trading as CoreLogic Asia Pacific (CoreLogic) and its licensors are the sole and exclusive owners of all rights, title and interest (including intellectual property rights) subsisting in this publication including any data, analytics, statistics and other information. All rights reserved. No reproduction, distribution, or transmission of the copyrighted materials is permitted. The information is deemed reliable but not guaranteed.

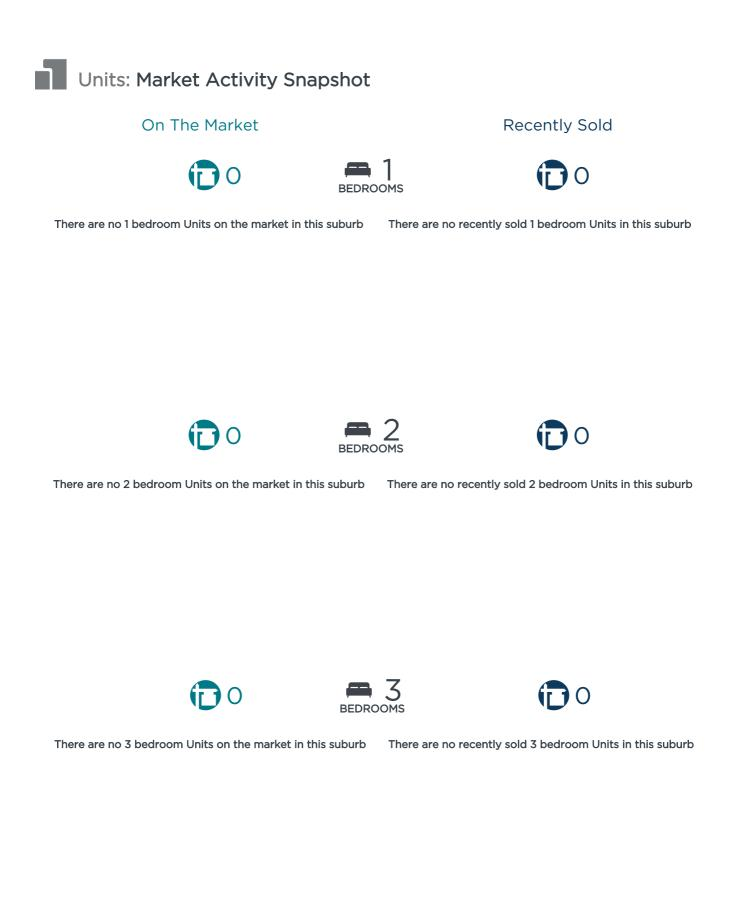
CoreLogic

Units: For Sale



Change in Median Value





= number of units currently On the Market or Sold within the last 6 months

04 September 2024

(F

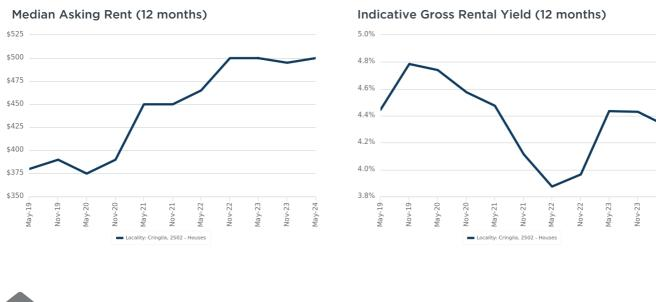
© Copyright 2024 | RP Data Pty Ltd trading as CoreLogic Asia Pacific (CoreLogic) and its licensors are the sole and exclusive owners of all rights, title and interest (including intellectual property rights) subsisting in this publication including any data, analytics, statistics and other information. All rights reserved. No reproduction, distribution, or transmission of the copyrighted materials is permitted. The information is deemed reliable but not guaranteed.

CoreLogic

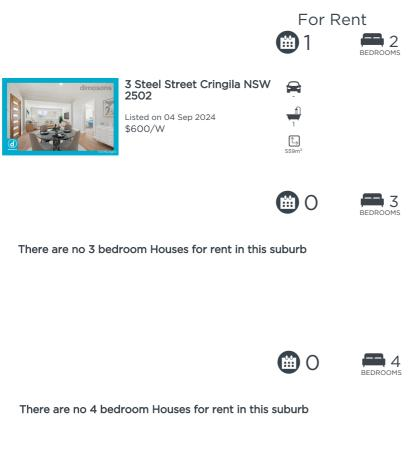
May-24-



Houses: For Rent



## Houses: Rental Activity Snapshot



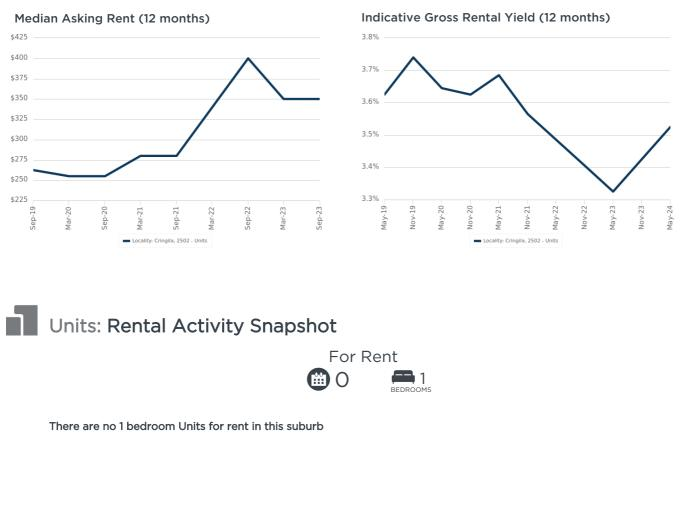
= number of houses observed as On the Market for Rent within the last month

04 September 2024

CoreLogic



### Units: For Rent







There are no 2 bedroom Units for rent in this suburb





There are no 3 bedroom Units for rent in this suburb

= number of units observed as On the Market for Rent within the last month

04 September 2024

### DISCLAIMER

### Copyright

This publication reproduces materials and content owned or licenced by CoreLogic and may include data, statistics, estimates, indices, photographs, maps, tools, calculators (including their outputs), commentary, reports and other information (CoreLogic Data).

#### CoreLogic Standard Disclaimer

The CoreLogic Data provided in this publication is of a general nature and should not be construed as specific advice or relied upon in lieu of appropriate professional advice.

While CoreLogic uses commercially reasonable efforts to ensure the CoreLogic Data is current, CoreLogic does not warrant the accuracy, currency or completeness of the CoreLogic Data and to the full extent permitted by law excludes liability for any loss or damage howsoever arising (including through negligence) in connection with the CoreLogic Data.

This publication contains data and statistics provided by the Australian Bureau of Statistics, available at http://www.abs.gov.au/ and reproduced under Creative Commons Attribution 2.5 http://creativecommons.org/licenses/by/2.5/au/legalcode.

#### Mapping Data

A map showing an area or boundaries of a property is indicative only and may not be complete or accurate.

#### State and Territory Data

Contains property sales information provided under licence from the Land and Property Information ("LPI"). RP Data Pty Ltd trading as CoreLogic is authorised as a Property Sales Information provider by the LPI.

If you have any questions or concerns about the information in this report, please contact our customer care team.

Within Australia: 1300 734 318 Outside Australia: (+61) 7 3114 9999 Email us:customercare@corelogic.com.au